Atlas Maps

Printed with permission of Nystrom



LAND AREAS AND POPULATIONS

Continent	Long	Area	Percentage of World		Percentage of World
or Region	sq. mi.	sq. km	Land Area	Population	Population
Africa	11,680,000	30 251 000	20.2	712,700,000	12.2
Antarctica	5,400,000	14 000 000	9.3	0	0.0
Asia	16,992,000	44 009 000	29.4	3,594,000,000	61.5
Australia	2,978,000	7 713 000	5.2	18,400,000	0.3
Europe	4,033,000	10 445 000	7.0	712,900,000	12.2
Nonh America	9,348,000	24 211 000	16.2	464,700,000	7.9
South America	6,885,000	17 832 000	11.9	333,300,000	5.7
Pacific Islands	491,000	1 272 000	0.8	10,900,000	0.2

HIGHEST AND LOWEST ELEVATIONS

Continent Africo	Highest Elevation ft. (m) above sea level Mr. Kilimanjaro, Tanzania 19,340 (5.895)	Lowest Elevation ft. (m) below sea level Loke Assal, Djibouti 512 (156)
Antoretico	Vinson Massif 16,864 (5 1.40)	Bentley Subglacial Trench 8,327 (2,538)
Asio	Mt. Everest, Nepal-China 29,028 (8 848)	Dead Sea, Israel-Jordan 1,312 [400]
Australia	Mt. Kosciuszko, Australia 7,310 (2 228)	take Eyre, Australia 52 (16)
Europe	Mt. Elbrus, Russia 18,510 (5 642)	Caspian Sea, Russia 92 (28)
North Americo	Mt. McKinley, U.S. 20,320 [6 194]	Death Valley, U.S. 282 [56]
South America	Mt. Aconcagua, Argentina 22,831 (6 959)	Valdes Peninsula, Argentina 131 [40]

LARGEST URBAN AREAS

City and Country	Actual in 1996	Population Projected for 2015
Tokyo, Japan	27,200,000	28,900,000
Mexico City, Mexico	16,900,000	19,200,000
Sao Paulo, Brazil	16,800,000	20,300,000
New York, United States	16,400,000	17,600,000
Bombay (Mumbai), India	15,700,000	26,200,000
Shanghai, China	13,700,000	18,000,000
Los Angeles, United States	12,600,000	14,200,000
Calcutta, India	12,100,000	17,300,000
Buenos Aires, Argentino	11,900,000	13,900,000
Seoul, South Korea	11,800,000	13,000,000
Beijing, China	11,400,000	15,600,000
Logos, Nigeria	10,900,000	24,600,000
Osaka, Japan	10,600,000	10,600,000
Delhi, India	10,300,000	16,900,000
Rio de Janeiro, Brazil	10,300,000	11,900,000
Karachi, Pakistan	10,100,000	19,400,000
Cairo, Egypt	9,900,000	14,400,000
Monilo, Philippines	9,600,000	14,700,000
Tionjin, China	9,600,000	13,500,000
Paris, France	9,600,000	9,700,000
Mascow, Russia	9,300,000	9,300,000

OCEAN AREAS AND AVERAGE DEPTHS

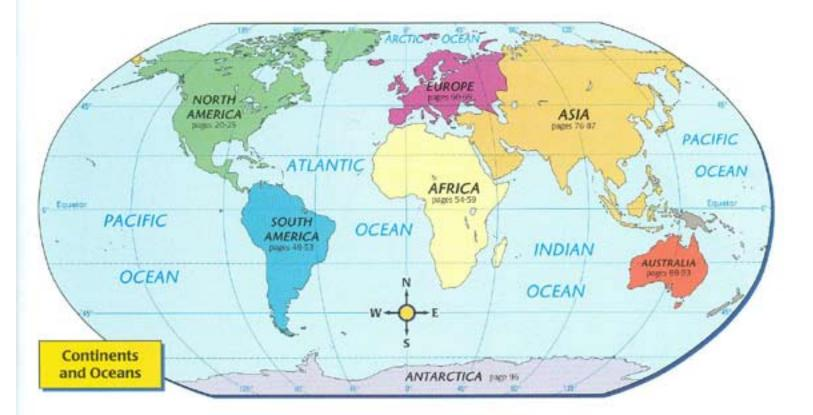
	Ar	00	Average Depth		
Ocean	sq. mi.	sq. km	ft.	m	
Pacific Ocean Arlantic Ocean Indian Ocean Arctic Ocean	63,800,000 31,830,000 28,360,000 5,440,000	165 250 000 82 440 000 73 440 000 14 090 000	14,040 12,890 10,040 3,950	4 280 3 930 3 060 1 205	

LARGEST LAKES

	Area			
Lake and Continent	sq. mi.	sq. km		
Caspian Sea, Asia and Europe	143,250	371 000		
Superior, North America	31,700	82 103		
Victoria, Africa	26,828	69.484		
Huron, North America	23,000	59 570		
Michigan, North America	22,300	57 760		
Aral Sea, Asia	15,500	40 100		
Tanganyika, Africa	12,700	32 900		
Baikal, Asia	12,162	31 499		
Great Bear, North America	12,096	31 328		
Nyasa (Malawi), Africa	11,100	28 7 49		
Great Slave, North America	11,030	28 568		
Erie, North America	9,910	25 670		
Winnipeg, North America	9,416	24 387		
Ontario, North America	7,320	18 960		
Ladaga, Europe	6,835	17 703		

LONGEST RIVERS

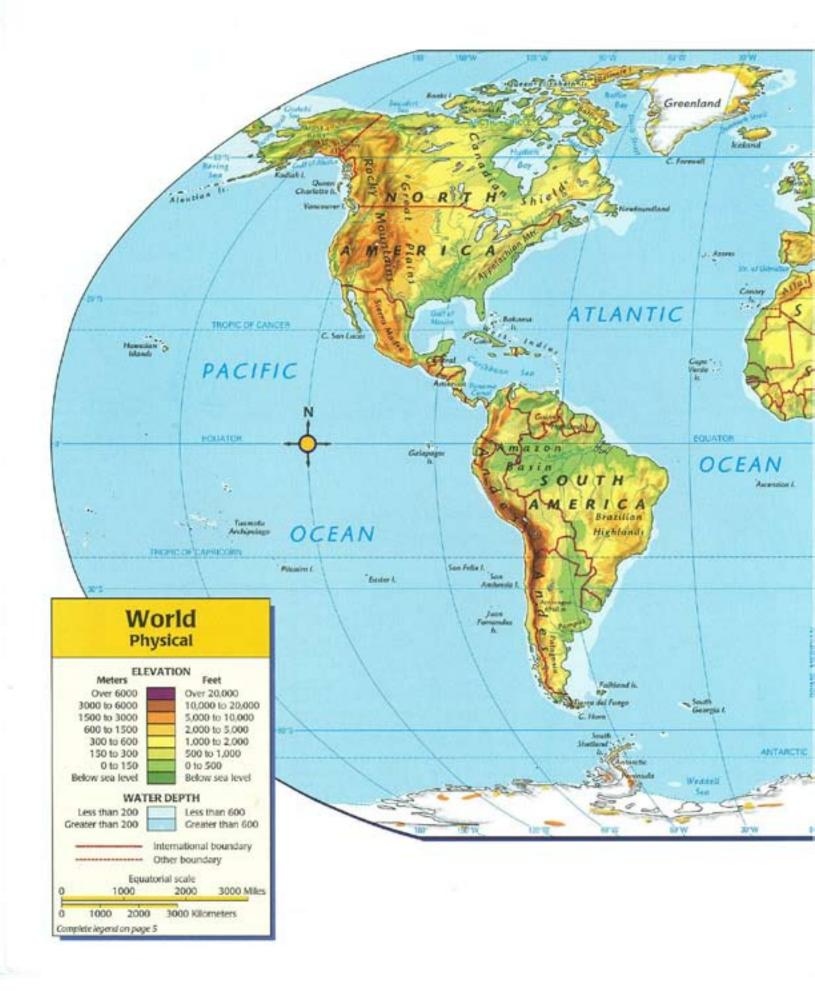
	Ler	ngth
River and Continent	mi,	km
Nile, Africa	4,132	6 650
Amazon, South America	4,000	6 437
Yangtze, Asia	3,915	6 300
Mississippi-Missouri, North America	3,741	6 020
Yenisey, Asia	3,442	5 540
Huang, Asia	3,395	5 464
Ob, Asia	3,361	5 409
Porana, South America	3,032	4 880
Congo, Africa	2,900	4 700
Amur, Asia	2,761	4 4 4 4
Lena, Asia	2,734	4 400
Mekong, Asia	2,702	4 350
Mackenzie, North America	2,635	4 241
Niger, Africa	2,600	4 200
Volga, Europe	2,193	3 530
Volga, Europe	2,193	3 530



Complete Legend Physical and Political Reference Maps

AND AND W	ATER FEATURES		ATION	LET	TERING !	STYLES	
~~	River	Meters Over 6000 3000 to 6000	Feet Over 20,000 10,000 to 20,000		ARAGUAY	SIA	Continent
Same and a second	Canal	1500 to 3000 600 to 1500	5,000 to 10,000 2,000 to 5,000		Freat Plai	ns	Land feature
	Waterfall	300 to 600 150 to 300	1,000 to 2,000 500 to 1,000		RCTIC O		Water feature
\bigcirc	Lake	0 to 150 Below sea level	0 to 500 Below sea level		nkatchewaw dessa	R	Water feature City
\bigcirc	Seasonal or dry lake	Less than 200	Less than 600		J.S.)		Possession
	Dam	Creater than 200 Metric numb	Greater than 600 bers are rounded.		100		
3993)	Wedands	POLITICAL BOU	INDARIES		TES Lagos	A city's	relative size is
0	toe cap, glacier		International boundary	- 1	Vladivostok Ilécce	showmit	by the size of ool and lettering,
	loe shelf		Internal boundary (state, province, territory)		Tokyo	Nationa	il capital
*	Mountain peak		Other boundary (disputed or undefined)		Hartford	Other o	
			Small country or possession			istate, p	rovince, territory

6 • WORLD

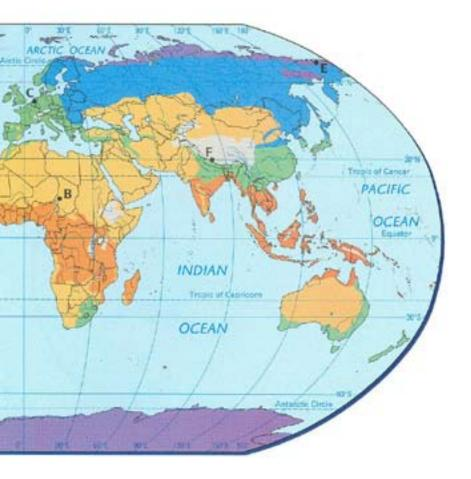


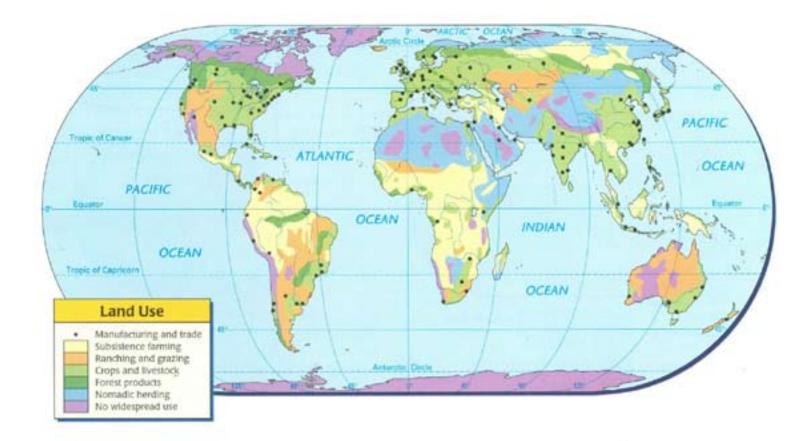


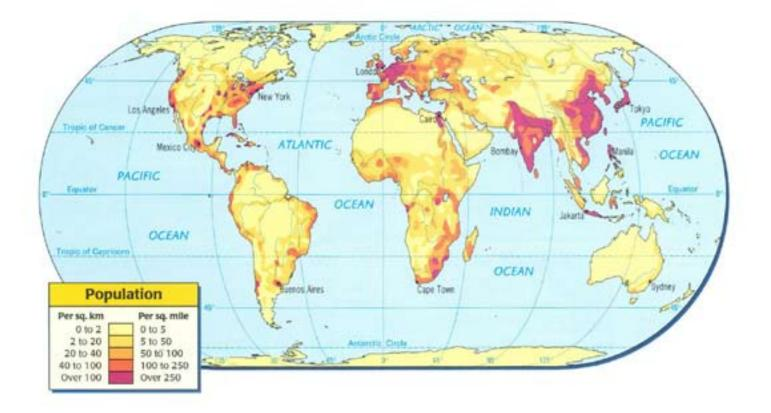
12 • WORLD

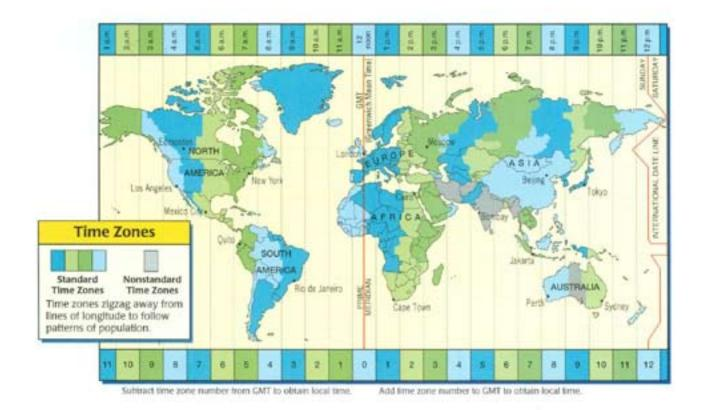


WORLD • 13









THIS PAGE LEFT BLANK INTENTIONALLY.





28 • CANADA



Complete legend on page 5

